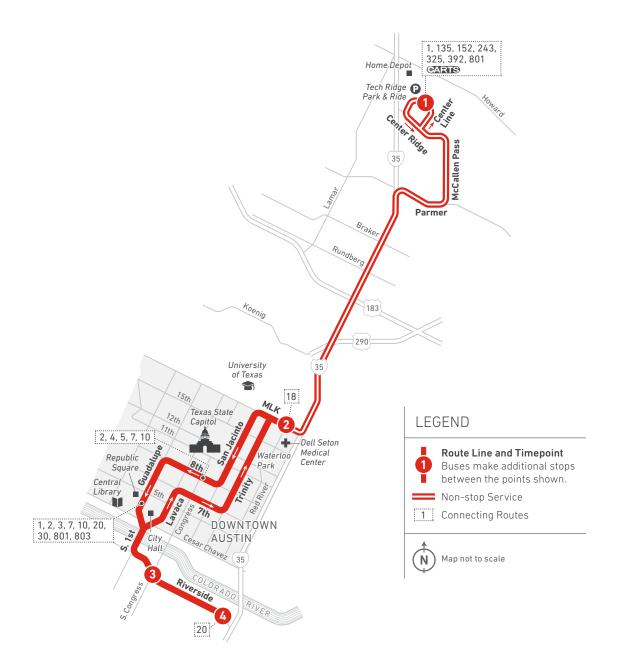
935 Tech Ridge Express





Scan the QR

code to see an

this route map.

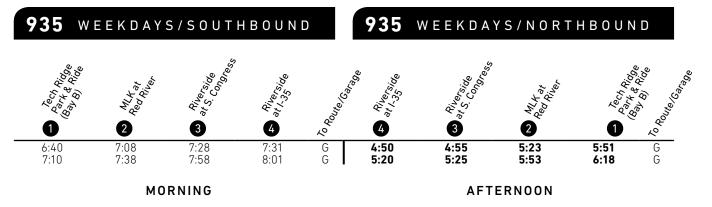
online version of

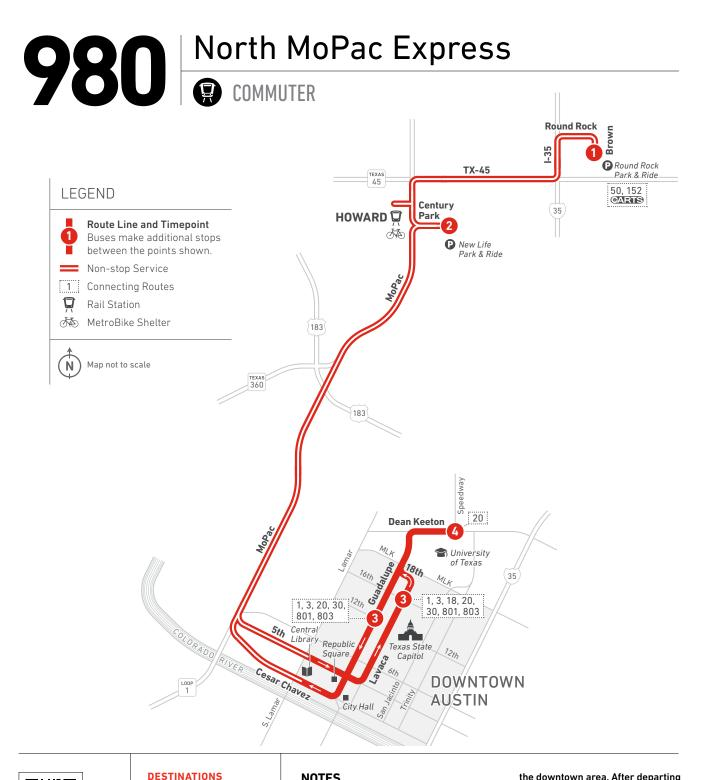
• Home Depot

- Tech Ridge Park & Ride
- University of Texas
- Dell Seton Medical Center
- Waterloo Park
- Texas State Capitol
- Downtown Austin
- Republic Square
- Central Library
- City Hall

NOTES

- Southbound—after departing Tech Ridge Park & Ride, all buses are instructed to "make best time" as traffic and safety will allow. The scheduled times for arrival to the UT campus and downtown areas are approximate. After departing Tech Ridge Park & Ride, service will be "drop-off" only (no additional passengers will be allowed to board).
- Northbound—all buses are instructed to adhere to all timepoints within the downtown area. After departing MLK/ Red River, all buses are instructed to "make best time" as traffic and safety will allow. The scheduled times for arrival to Tech Ridge Park & Ride are approximate. After arriving at Tech Ridge Park & Ride, some trips will continue to Route 135.
- For more information on CARTS service, please visit ridecarts.com.







Scan the QR code to see an online version of this route map.

NOTES

Round Rock Park & Ride

New Life Park & Ride

Central Library

City Hall

Republic Square

Texas State Capitol

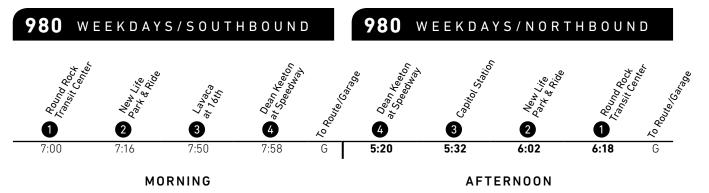
Downtown Austin

University of Texas

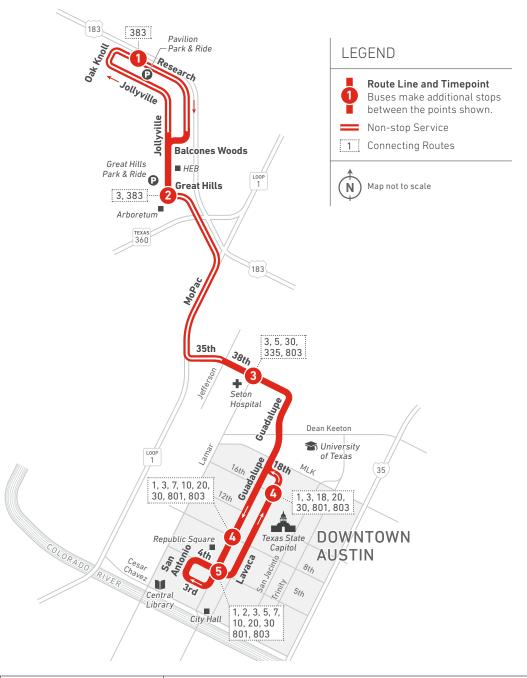
- Route 980 normally operates between Howard Station and downtown, but it includes service from Round Rock Transit Center once in the morning and to Round Rock once in the afternoon.
- · Southbound—after departing New Life Park and Ride, all buses are instructed to "make best time" as traffic and safety will allow. The scheduled times for arrival to the UT campus and downtown areas are approximate.
- · Northbound— all buses are instructed to adhere to all timepoints within

the downtown area. After departing downtown, all buses are instructed to "make best time" as traffic and safety will allow. The scheduled times for arrival and departure from New Life Park and Ride and Round Rock Park and Ride are approximate.

- · After departing New Life Park and Ride, service will be "drop-off" only (no additional passengers will be allowed to board).
- · For more information on CARTS service please visit ridecarts.com.









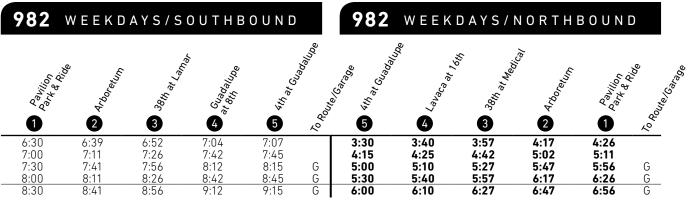
Scan the QR code to see an online version of this route map.

DESTINATIONS

- Pavilion Park & Ride
- HEB
- Great Hills Park & Ride
- Arboretum • Seton Hospital
- University of Texas
- Texas State Capitol
- Downtown Austin
- Central Library
- Republic Square
- City Hall

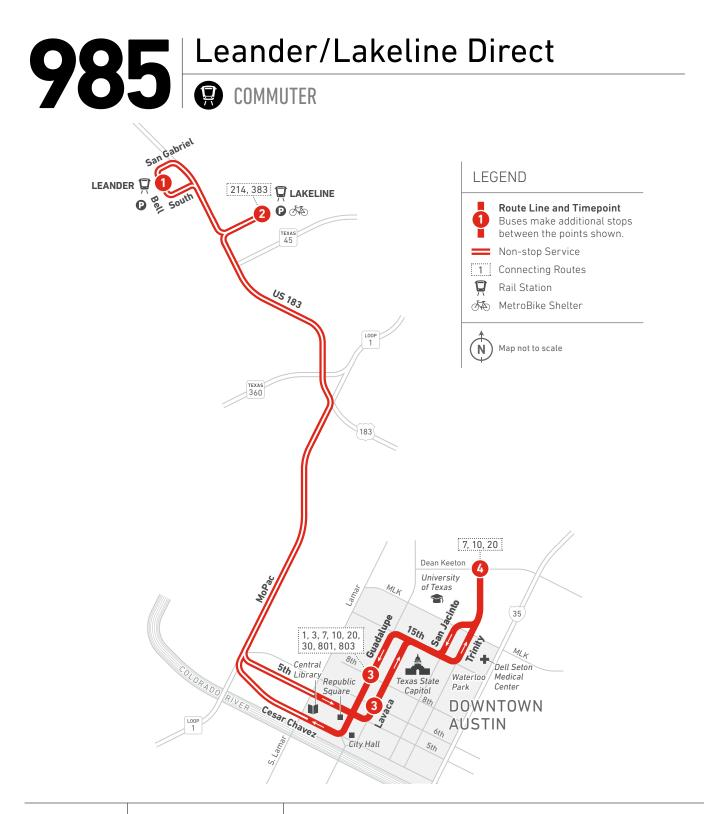
NOTES

- Southbound—after departing the Arboretum, all buses are instructed to "make best time" as traffic and safety will allow. The scheduled times for arrival to points along 38th St., the UT campus and downtown areas are approximate.
- After departing 38th and Lamar, service will be "drop-off" only (no additional passengers will be allowed to board).
- Northbound—all buses are instructed to adhere to all timepoints within the downtown area. After departing 38th/Lamar, all buses are instructed to "make best time" as traffic and safety will allow. The scheduled times for arrival and departure from Arboretum (Jollyville/Braker) are approximate.



MORNING

AFTERNOON





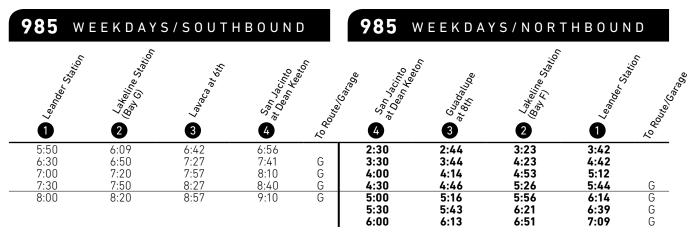
Scan the QR code to see an online version of this route map.

DESTINATIONS

- Leander Station
- Lakeline Station
- Central Library
- Republic Square
 City Hall
- Downtown Austin
- Texas State Capitol
- Waterloo Park
- Dell Seton Medical Center
- University of Texas

NOTES

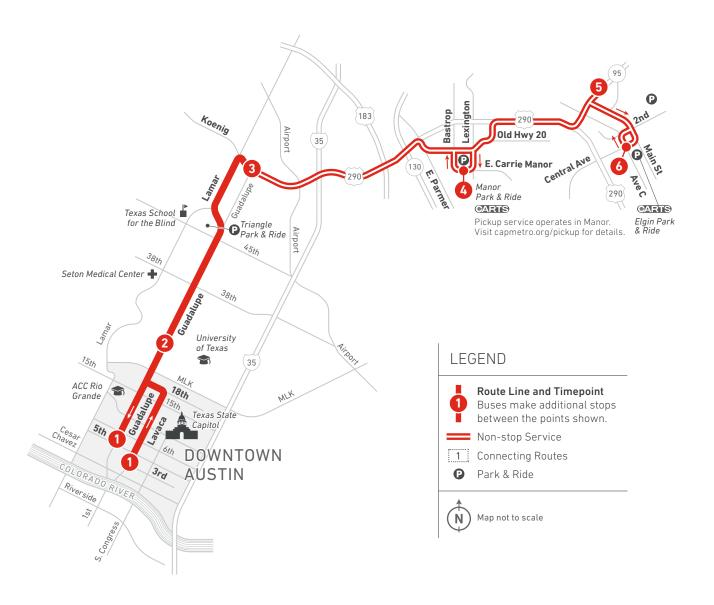
- Operators may use SH 45 instead of US 183 at their discretion.
- Southbound—after departing Lakeline Station Park & Ride, all buses are instructed to "make best time" as traffic and safety will allow. The scheduled times for points along the UT campus and downtown areas are approximate. After departing Lakeline Station Park & Ride, service will be "dropoff" only (no additional passengers will be allowed to board).
- Northbound—all buses are instructed to adhere to all timepoints within the downtown area. After departing downtown, all buses are instructed to "make best time" as traffic and safety will allow. The scheduled times for arrival to Leander and Lakeline Station are approximate.
- For more information on CARTS service please visit ridecarts.com.



MORNING

AFTERNOON

990 Manor/Elgin Express





Scan the QR code to see an online version of this route map.

DESTINATIONS

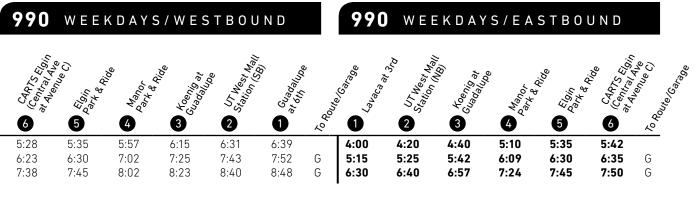
- Downtown Austin
- University of Texas
- Texas State Capitol
- ACC Rio Grande
- Seton Medical CenterTexas School
- for the Blind
- Triangle Park & Ride
- Manor Park & Ride
- Elgin Park & Ride

NOTES

- Westbound—after departing Manor Park & Ride, all buses are instructed to "make best time" as traffic and safety will allow. The scheduled times for points along Koenig, Lamar and Guadalupe (the university and downtown) are approximate. After departing Manor Park & Ride, service will be "drop off" only (no additional passengers will be allowed to board).
- Eastbound—all buses are instructed to adhere to all timepoints within the downtown area. After departing

Guadalupe/23rd, all buses are instructed to "make best time" as traffic and safety will allow. The scheduled times for arrival to Manor and Elgin Park & Rides are approximate.

 Regular CapMetro fares apply between Austin and Manor. Continuing service to/ from Elgin is provided by CARTS at an additional cost. Visit <u>ridecarts.com</u> for more information.



MORNING

AFTERNOON



See something suspicious? Report it to us!

Use any of our reporting tools for fastest response. Stay safe & anonymous.









Visit CapMetro.org/Safety



 \rightarrow

Use the See Say App

Text-a-Tip at 512-488-4200